Central Texas Region

REGIONAL SNAPSHOT

The 20-county Central Texas region covers about 17,100 square miles in the heart of Texas, stretching from Hillsboro in the north to Interstate 45 in the east, to East Yegua Creek in the south to the confluence of the San Saba and Colorado rivers.

The region includes three metropolitan statistical areas (MSAs): the College Station-Bryan MSA, the Waco MSA and the Killeen-Temple MSA.



\$71.5 Billion

CENTRAL TEXAS REGION GROSS DOMESTIC PRODUCT, 2022

ABOUT 3 PERCENT OF TEXAS' GDP OF \$2.4 TRILLION.

CENTRAL TEXAS REGION COUNTIES:

BELL BOSQUE BRAZOS BURLESON CORYELL FALLS FREESTONE GRIMES HAMILTON HILL LAMPASAS I FON LIMESTONE MADISON MCLENNAN MILAM MILLS ROBERTSON SAN SABA WASHINGTON

POPULATION CHANGE (2012 TO 2022)

REGIO

13.2%

15.10/0

6.2%

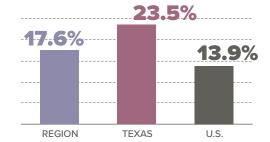
Brazos County and Bell County led the region's growth, rising by 20.8 percent and 19.5 percent, respectively, between 2012 and 2022.

JOBS & WAGES

Around 468,000 people were employed in the region in 2022, an increase of more than 70,000 jobs from 2012. Higher education is a top industry by employment, growth and location quotient (LQ). An LQ of 1.25 or higher indicates the industry is highly concentrated and unique to the regional economy.

IO

PERCENT CHANGE IN TOTAL JOBS, 2012 TO 2022



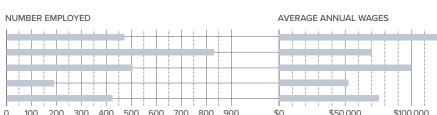
TOP INDUSTRIES BY LOCATION QUOTIENT, 2022

LESSORS OF NONFINANCIAL INTANGIBLE ASSETS (EXCEPT COPYRIGHTED WORKS)

POULTRY AND EGG PRODUCTION 5.93

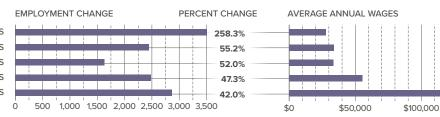
COAL MINING 3.86

LIME AND GYPSUM PRODUCT MANUFACTURING 3.80 SUPPORT ACTIVITIES FOR RAIL TRANSPORTATION 3.78



INDUSTRIES WITH LARGEST TOTAL JOBS GROWTH, 2012 TO 2022

SPECIAL FOOD SERVICES
SERVICES TO BUILDINGS AND DWELLINGS
INDIVIDUAL AND FAMILY SERVICES
BUILDING EQUIPMENT CONTRACTORS
OFFICES OF PHYSICIANS



Glenn Hegar

Texas Comptroller of Public Accounts

To see the complete 2024 Regional Reports, visit: comptroller.texas.gov/economy/economic-data/regions/2024/

\$150,000

\$150,000