Southeast Region

REGIONAL SNAPSHOT

The 15-county Southeast region covers about 12,000 square miles, stretching from the Gulf of Mexico to Nacogdoches along the Louisiana border. The region contains one metropolitan statistical area (MSA), the Beaumont-Port Arthur MSA.



S46.5 Billion SOUTHEAST REGION

GROSS DOMESTIC PRODUCT. 2022

ABOUT 1.9 PERCENT OF TEXAS' GDP OF \$2.4 TRILLION.

SOUTHEAST REGION COUNTIES:

ANGELINA HARDIN HOUSTON JASPER **JEFFERSON** NACOGDOCHES NEWTON

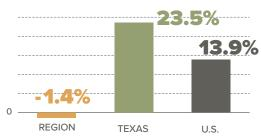
ORANGE POLK SABINE SAN AUGUSTINE SAN JACINTO SHELBY TRINITY TYLER





The region's population changed little between 2012 to 2022. Four counties in the region recorded population growth during this period. Polk County saw the greatest percentage rise in population at 17 percent.

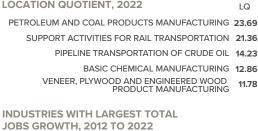
PERCENT CHANGE IN TOTAL JOBS, 2012 TO 2022



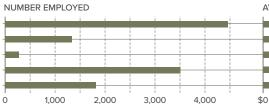
JOBS & WAGES

Nearly 261,000 people are employed in the region, with about 58 percent located in the Beaumont-Port Arthur MSA. Several of the most concentrated industries are related to manufacturing. These industries have a high location guotient or LQ (above 1.25), indicating the region may possess a competitive advantage in those industries.





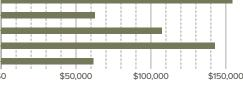
COMMERCIAL AND INDUSTRIAL MACHINERY AND EQUIPMENT (EXCEPT AUTOMOTIVE AND ELECTRONIC) REPAIR AND MAINTENANCE INDIVIDUAL AND FAMILY SERVICES OUTPATIENT CARE CENTERS SUPPORT ACTIVITIES FOR RAIL TRANSPORTATION LESSORS OF REAL ESTATE 0



EMPLOYMENT CHANGE PERCENT CHANGE 106.2% 85.6% 77.6% 76.1% 54.9% 1,000 4 000

3,000







Glenn Hegar

2.000

THE SOUTHEAST REGION IS ONE OF THE COMPTROLLER'S 12 ECONOMIC REGIONS.

To see the complete 2024 Regional Reports, visit: comptroller.texas.gov/economy/economic-data/regions/2024/

Sources: JobsEQ; U.S. Bureau of Labor Statistics, Quarterly Census of Employment and Wages; U.S. Census Bureau; U.S. Bureau of Economic Analysis Texas Department of Transportation; Texas Comptroller of Public Accounts 96-1779-5 (3/24)