REGIONAL SNAPSHOT

SOUTH TEXAS

The 28-county South Texas region covers about 37,800 square miles in southern Texas, stretching along the Mexican border from Del Rio to Brownsville and up the Gulf Coast past Rockport to Aransas Pass and San Antonio Bay.

The region includes four metropolitan statistical areas (MSAs): the Brownsville-Harlingen MSA, comprising Cameron County; the Corpus Christi MSA, which includes Aransas, Nueces and San Patricio counties; the Laredo MSA, comprising Webb County; and the McAllen-Edinburg-Mission MSA, comprising Hidalgo County.

SOUTH TEXAS REGION COUNTIES:

LIVE OAK

REFUGIO MCMULLEN VAL VERDE

TOP 10 INDUSTRIES BY LOCATION QUOTIENT 1. LEATHER AND ALLIED PRODUCT 6. JUSTICE, PUBLIC ORDER AND MANUFACTURING 2. SUPPORT ACTIVITIES FOR MINING

- 3. PETROLEUM AND COAL PRODUCTS MANUFACTURING
- 4. FISHING, HUNTING AND
- TRAPPING 5. PIPELINE TRANSPORTATION Source: JobsEQ®

THIS ANALYSIS PREDATES THE COVID-19 CRISIS AND ECONOMY AND A COMPARATIVE PURPOSES

SAFETY ACTIVITIES 7. SUPPORT ACTIVITIES FOR TRANSPORTATION 8. AMBULATORY HEALTH CARE

- SERVICES 9. OIL AND GAS EXTRACTION
- 10 MUSEUMS HISTORICAL SITES AND SIMILAR INSTITUTIONS

POPULATION GROWTH


SOUTH TEXAS REGION VS. TEXAS AND U.S., 2010-2019

REGION TEXAS Source: U.S. Census Bureau

In 2019, the South Texas region's estimated total population was more than 2.4 million, or 8.4 percent of the state's total population. That marked an increase of 7.4 percent (about 169,000 people) since the 2010 Census.

AVERAGE ANNUAL EARNINGS BY EDUCATIONAL ATTAINMENT, SOUTH TEXAS REGION

LESS THAN HIGH SCHOOL HIGH SCHOOL OR FOUIVALENT NO COLLEGE SOME COLLEGE OR ASSOCIATE DEGREE BACHELOR'S DEGREE OF ADVANCED DEGREE



0 \$20,000 \$40,000 \$60,000 Sources: U.S. Census Bureau and JobsEQ

South Texas region workers with some college or associate degrees and stable jobs earned an average of \$4,082 more annually than those with a high school degree, while those with at least a bachelor's degree earned an average of \$17,798 more.

JOBS & WAGES

From 2009 to 2019, the South Texas region's employment rose by more than 14 percent, less than growth in the state as a whole. In 2019, the region accounted for about 6.7 percent of the state's total employment.

The South Texas region's most significant occupations are shown below, sorted by numerical growth during the last five years.

TOP OCCUPATIONS IN SOUTH TEXAS REGION BY NUMERIC GROWTH, 2014-2019

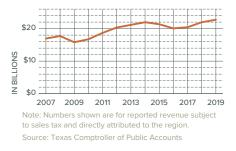
OTHER PERSONAL CARE AND SERVICE WORKERS FOOD- AND BEVERAGE-SERVING WORKERS HEALTH DIAGNOSING AND TREATING PRACTITIONERS BUSINESS OPERATIONS SPECIALISTS HEALTH TECHNOLOGISTS AND TECHNICIANS

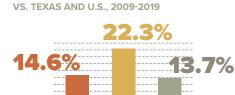
> Note: Data are as of Q4 2019 except wage data, which represent covered employment in 2018

REGIONAL ECONOMY

In 2019, taxable sales directly attributable to businesses in the region exceeded \$22.7 billion, contributing about 4.1 percent to the state's overall taxable sales.

REGIONAL RECEIPTS SUBJECT TO SALES TAX





EMPLOYMENT GROWTH, SOUTH TEXAS REGION



Note: Figures include private- and public-sector employees with the exception of active-duty military personnel, railroad employees, religious institution employees and the self-employed. Sources: JobsEQ and U.S. Bureau of Labor Statistics



\$0

Source: JobsEQ

\$50.000

\$100.000

SUMMARY

60,000

30.000

The South Texas region and its 28 counties have many unique economic conditions and challenges. Webb County, with the city of Laredo at its center, and

The region has a high concentration education industries as well as industries; these help differentiate

Glenn Hegar

THE SOUTH TEXAS REGION IS ONE OF THE COMPTROLLER'S 12 ECONOMIC REGIONS. To see a complete list of these regions, plus more in-depth county-by-county data, visit: comptroller.texas.gov/economy/economic-data/regions/