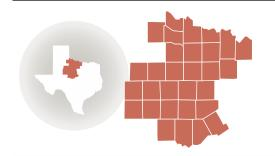
# REGIONAL SNAPSHOT

### NORTHWEST REGION



# S24.8 Billinn

**NORTHWEST REGION** GROSS DOMESTIC PRODUCT. 2020

1.4 PERCENT OF TEXAS' GDP OF \$1.8 TRILLION.

#### **NORTHWEST REGION COUNTIES:**

**ARCHER BAYLOR** BROWN CALLAHAN CLAY **FISHER** 

COLEMAN. COMANCHE COTTLE **EASTLAND** 

FOARD **HARDEMAN HASKELL JACK JONES** 

KENT KNOX **MITCHELL** MONTAGUE NOLAN

**RUNNELS SCURRY** SHACKELFORD **STEPHENS** STONEWALL

**TAYLOR THROCKMORTON** WICHITA WILBARGER YOUNG

The 30-county Northwest region covers about 27,600 square miles, stretching from Oklahoma south to the Colorado River and abutting Big Spring in the west and the Fort Worth metro in the east.

The region includes two metropolitan statistical areas (MSAs): the Abilene MSA, comprising Callahan, Jones and Taylor counties, and the Wichita Falls MSA, comprising Archer, Clay and Wichita counties.

# POPULATION CHANGE

The region's population remained relatively constant between 2010 and 2020. Taylor County led regional population gains during this period at 8.9 percent.

**REGION** 



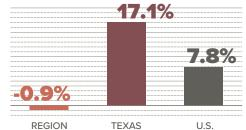
U.S.

\$100,000

## **JOBS & WAGES**


Nearly 225,000 people were employed in the region in 2020. Several manufacturing industries have a location quotient (LQ) of 1.25 or higher, indicating the region has a competitive advantage in those industries. Health care industries led regional job growth between 2015 and 2020.

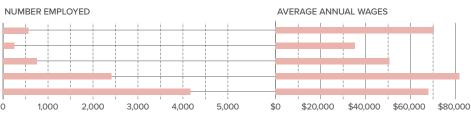




TOP INDUSTRIES BY **LOCATION QUOTIENT, 2020** 

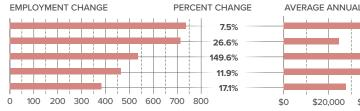
LIME AND GYPSUM PRODUCT MANUFACTURING 24.80 FOOTWEAR MANUFACTURING CLAY PRODUCT AND REFRACTORY MANUFACTURING OIL AND GAS EXTRACTION SUPPORT ACTIVITIES FOR MINING

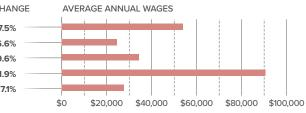




INDUSTRIES WITH LARGEST TOTAL **JOBS GROWTH, 2015 TO 2020** 

> GENERAL MEDICAL AND SURGICAL HOSPITALS SERVICES TO BUILDINGS AND DWELLINGS VOCATIONAL REHABILITATION SERVICES OFFICES OF PHYSICIANS **BUSINESS SUPPORT SERVICES**





Glenn Hegar

Texas Comptroller of Public Accounts